
## **APPENDIX D DATABASE SEARCHES**



# **EPBC Act Protected Matters Report**

This report provides general guidance on matters of national environmental significance and other matters protected by the EPBC Act in the area you have selected.

Information on the coverage of this report and qualifications on data supporting this report are contained in the caveat at the end of the report.

Information is available about <u>Environment Assessments</u> and the EPBC Act including significance guidelines, forms and application process details.

Report created: 20/03/19 10:13:56

**Summary** 

**Details** 

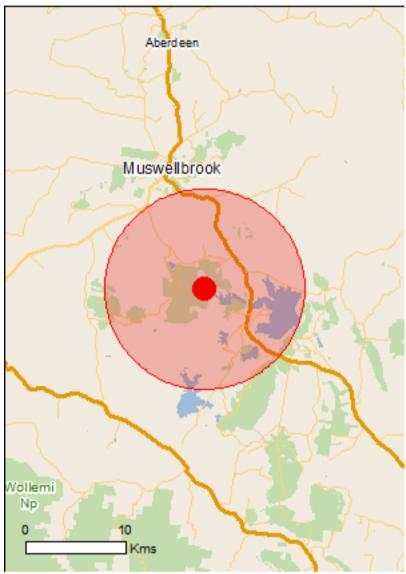
**Matters of NES** 

Other Matters Protected by the EPBC Act

**Extra Information** 

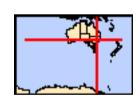
Caveat

<u>Acknowledgements</u>



This map may contain data which are ©Commonwealth of Australia (Geoscience Australia), ©PSMA 2010

Coordinates
Buffer: 10.0Km



# **Summary**

## Matters of National Environmental Significance

This part of the report summarises the matters of national environmental significance that may occur in, or may relate to, the area you nominated. Further information is available in the detail part of the report, which can be accessed by scrolling or following the links below. If you are proposing to undertake an activity that may have a significant impact on one or more matters of national environmental significance then you should consider the <u>Administrative Guidelines on Significance</u>.

World Heritage Properties:	None
National Heritage Places:	None
Wetlands of International Importance:	1
Great Barrier Reef Marine Park:	None
Commonwealth Marine Area:	None
Listed Threatened Ecological Communities:	4
Listed Threatened Species:	29
Listed Migratory Species:	14

## Other Matters Protected by the EPBC Act

This part of the report summarises other matters protected under the Act that may relate to the area you nominated. Approval may be required for a proposed activity that significantly affects the environment on Commonwealth land, when the action is outside the Commonwealth land, or the environment anywhere when the action is taken on Commonwealth land. Approval may also be required for the Commonwealth or Commonwealth agencies proposing to take an action that is likely to have a significant impact on the environment anywhere.

The EPBC Act protects the environment on Commonwealth land, the environment from the actions taken on Commonwealth land, and the environment from actions taken by Commonwealth agencies. As heritage values of a place are part of the 'environment', these aspects of the EPBC Act protect the Commonwealth Heritage values of a Commonwealth Heritage place. Information on the new heritage laws can be found at http://www.environment.gov.au/heritage

A <u>permit</u> may be required for activities in or on a Commonwealth area that may affect a member of a listed threatened species or ecological community, a member of a listed migratory species, whales and other cetaceans, or a member of a listed marine species.

Commonwealth Land:	3
Commonwealth Heritage Places:	None
Listed Marine Species:	21
Whales and Other Cetaceans:	None
Critical Habitats:	None
Commonwealth Reserves Terrestrial:	None
Australian Marine Parks:	None

### **Extra Information**

This part of the report provides information that may also be relevant to the area you have nominated.

State and Territory Reserves:	None
Regional Forest Agreements:	1
Invasive Species:	32
Nationally Important Wetlands:	None
Key Ecological Features (Marine)	None

# **Details**

Frogs

# Matters of National Environmental Significance

Wetlands of International Importance (Ramsar)	[ Resource Information ]
Name	Proximity
<u>Hunter estuary wetlands</u>	50 - 100km upstream

Listed Threatened Ecological Communities		[ Resource Information ]	
For threatened ecological communities where the distribution is well known, maps are derived from recovery plans, State vegetation maps, remote sensing imagery and other sources. Where threatened ecological community distributions are less well known, existing vegetation maps and point location data are used to produce indicative distribution maps.			
Name	Status	Type of Presence	
Central Hunter Valley eucalypt forest and woodland	Critically Endangered	Community likely to occur	
Hunter Valley Weeping Myall (Acacia pendula) Woodland	Critically Endangered	within area Community may occur within area	
Lowland Rainforest of Subtropical Australia	Critically Endangered	Community may occur	
White Box-Yellow Box-Blakely's Red Gum Grassy Woodland and Derived Native Grassland	Critically Endangered	within area Community likely to occur within area	
Listed Threatened Species		[ Resource Information ]	
Name	Status	Type of Presence	
Birds			
Anthochaera phrygia			
Regent Honeyeater [82338]	Critically Endangered	Foraging, feeding or related behaviour likely to occur within area	
Botaurus poiciloptilus			
Australasian Bittern [1001]	Endangered	Species or species habitat may occur within area	
Calidris ferruginea			
Curlew Sandpiper [856]	Critically Endangered	Species or species habitat may occur within area	
Erythrotriorchis radiatus			
Red Goshawk [942]	Vulnerable	Species or species habitat likely to occur within area	
<u>Grantiella picta</u>			
Painted Honeyeater [470]	Vulnerable	Species or species habitat likely to occur within area	
Lathamus discolor			
Swift Parrot [744]	Critically Endangered	Species or species habitat known to occur within area	
Numenius madagascariensis	· ·		
Eastern Curlew, Far Eastern Curlew [847]	Critically Endangered	Species or species habitat may occur within area	
Rostratula australis			
Australian Painted-snipe, Australian Painted Snipe [77037]	Endangered	Species or species habitat likely to occur within area	

Name	Status	Type of Presence
Heleioporus australiacus Giant Burrowing Frog [1973]  Litoria aurea	Vulnerable	Species or species habitat may occur within area
Green and Golden Bell Frog [1870]	Vulnerable	Species or species habitat likely to occur within area
<u>Litoria booroolongensis</u> Booroolong Frog [1844]	Endangered	Species or species habitat may occur within area
Mammals		
Chalinolobus dwyeri Large-eared Pied Bat, Large Pied Bat [183]	Vulnerable	Species or species habitat known to occur within area
Dasyurus maculatus maculatus (SE mainland populat Spot-tailed Quoll, Spotted-tail Quoll, Tiger Quoll (southeastern mainland population) [75184]	<u>ion)</u> Endangered	Species or species habitat known to occur within area
Nyctophilus corbeni Corben's Long-eared Bat, South-eastern Long-eared Bat [83395]	Vulnerable	Species or species habitat known to occur within area
Petauroides volans Greater Glider [254]	Vulnerable	Species or species habitat may occur within area
Petrogale penicillata  Brush-tailed Rock-wallaby [225]	Vulnerable	Species or species habitat likely to occur within area
Phascolarctos cinereus (combined populations of Qld, Koala (combined populations of Queensland, New South Wales and the Australian Capital Territory) [85104]	NSW and the ACT) Vulnerable	Species or species habitat known to occur within area
Pseudomys novaehollandiae  New Holland Mouse, Pookila [96]	Vulnerable	Species or species habitat likely to occur within area
Pteropus poliocephalus Grey-headed Flying-fox [186]	Vulnerable	Foraging, feeding or related behaviour known to occur within area
Plants Andreache procumbane		
Androcalva procumbens [87153]	Vulnerable	Species or species habitat may occur within area
Cynanchum elegans White-flowered Wax Plant [12533]	Endangered	Species or species habitat may occur within area
<u>Dichanthium setosum</u> bluegrass [14159]	Vulnerable	Species or species habitat likely to occur within area
Eucalyptus glaucina Slaty Red Gum [5670]	Vulnerable	Species or species habitat likely to occur within area
Euphrasia arguta [4325]	Critically Endangered	Species or species habitat may occur within area
Philotheca ericifolia [64942]	Vulnerable	Species or species habitat may occur within area
Prasophyllum sp. Wybong (C.Phelps ORG 5269) a leek-orchid [81964]	Critically Endangered	Species or species habitat may occur within

Name	Status	Type of Presence
		area
Pterostylis gibbosa Illawarra Greenhood, Rufa Greenhood, Pouched Greenhood [4562]	Endangered	Species or species habitat may occur within area
Thesium australe		
Austral Toadflax, Toadflax [15202]	Vulnerable	Species or species habitat may occur within area
		·
Reptiles		
Delma impar		
Striped Legless Lizard [1649]	Vulnerable	Species or species habitat known to occur within area
Listed Migratory Species		[ Resource Information
* Species is listed under a different scientific name of	on the EPBC Act - Threatene	d Species list.
Name	Threatened	Type of Presence
Migratory Marine Birds		
Apus pacificus		
Fork-tailed Swift [678]		Species or species habitat likely to occur within area
Migratory Terrestrial Species		
Hirundapus caudacutus		
White-throated Needletail [682]		Species or species habitat known to occur within area
Monarcha melanopsis		
Black-faced Monarch [609]		Species or species habitat known to occur within area
Motacilla flava		
Yellow Wagtail [644]		Species or species habitat may occur within area
Myiagra cyanoleuca		
Satin Flycatcher [612]		Species or species habitat known to occur within area
Rhipidura rufifrons		
Rufous Fantail [592]		Species or species habitat known to occur within area
Migratory Wetlands Species		
Actitis hypoleucos		Consider an annualisa habitat
Common Sandpiper [59309]		Species or species habitat may occur within area
Calidris acuminata		
Sharp-tailed Sandpiper [874]		Species or species habitat may occur within area
Calidris ferruginea		
Curlew Sandpiper [856]	Critically Endangered	Species or species habitat may occur within area
<u>Calidris melanotos</u>		
Pectoral Sandpiper [858]		Species or species habitat may occur within area
Gallinago hardwickii		
Latham's Snipe, Japanese Snipe [863]		Species or species habitat may occur within area
Numenius madagascariensis		
Eastern Curlew, Far Eastern Curlew [847]	Critically Endangered	Species or species habitat may occur within area
Pandion haliaetus		
Osprey [952]		Species or species habitat likely to occur

Name	Threatened	Type of Presence
		within area
<u>Tringa nebularia</u>		
Common Greenshank, Greenshank [832]		Species or species habitat may occur within area

## Other Matters Protected by the EPBC Act

Commonwealth Land [Resource Information]

The Commonwealth area listed below may indicate the presence of Commonwealth land in this vicinity. Due to the unreliability of the data source, all proposals should be checked as to whether it impacts on a Commonwealth area, before making a definitive decision. Contact the State or Territory government land department for further information.

Name

Commonwealth Land -

Commonwealth Land - Australian Telecommunications Commission

Defence - MUSWELLBROOK GRES DEPOT

Listed Marine Species		[Resource Information]
* Species is listed under a different scientific na	ame on the EPBC Act - Threat	ened Species list.
Name	Threatened	Type of Presence
Birds		
Actitis hypoleucos		
Common Sandpiper [59309]		Species or species habitat may occur within area
Apus pacificus		
Fork-tailed Swift [678]		Species or species habitat

Ardea alba

Great Egret, White Egret [59541] Species or species habitat

known to occur within area

likely to occur within area

Ardea ibis

Cattle Egret [59542] Species or species habitat

may occur within area

Calidris acuminata

Sharp-tailed Sandpiper [874] Species or species habitat

may occur within area

Calidris ferruginea

Curlew Sandpiper [856] Critically Endangered Species or species habitat

may occur within area

<u>Calidris melanotos</u>

Pectoral Sandpiper [858] Species or species habitat

may occur within area

Chrysococcyx osculans

Black-eared Cuckoo [705] Species or species habitat

known to occur within area

Name	Threatened	Type of Presence
Gallinago hardwickii		
Latham's Snipe, Japanese Snipe [863]		Species or species habitat may occur within area
Haliaeetus leucogaster		
White-bellied Sea-Eagle [943]		Species or species habitat known to occur within area
Hirundapus caudacutus		
White-throated Needletail [682]		Species or species habitat known to occur within area
Lathamus discolor		
Swift Parrot [744]	Critically Endangered	Species or species habitat known to occur within area
Merops ornatus		
Rainbow Bee-eater [670]		Species or species habitat may occur within area
Monarcha melanopsis		
Black-faced Monarch [609]		Species or species habitat known to occur within area
Motacilla flava		
Yellow Wagtail [644]		Species or species habitat may occur within area
Myiagra cyanoleuca		
Satin Flycatcher [612]		Species or species habitat known to occur within area
Numenius madagascariensis		
Eastern Curlew, Far Eastern Curlew [847]	Critically Endangered	Species or species habitat may occur within area
Pandion haliaetus		
Osprey [952]		Species or species habitat likely to occur within area
Rhipidura rufifrons		
Rufous Fantail [592]		Species or species habitat known to occur within area
Rostratula benghalensis (sensu lato)		
Painted Snipe [889]	Endangered*	Species or species habitat likely to occur within area
Tringa nebularia		
Common Greenshank, Greenshank [832]		Species or species habitat may occur within area

## **Extra Information**

Regional Forest Agreements	[ Resource Information ]
Note that all areas with completed RFAs have been included.	
Name	State
North East NSW RFA	New South Wales

Invasive Species [	Resource Information ]
Weeds reported here are the 20 species of national significance (WoNS), along with	other introduced plants
that are considered by the States and Territories to pose a particularly significant three	eat to biodiversity. The

following feral animals are reported: Goat, Red Fox, Cat, Rabbit, Pig, Water Buffalo and Cane Toad. Maps from Landscape Health Project, National Land and Water Resouces Audit, 2001.

Name	Status Type of Presence
Birds Acridathoras tristis	
Acridotheres tristis	Chasias ar anasias habitat
Common Myna, Indian Myna [387]	Species or species habitat
	likely to occur within area
Alauda arvensis	
Skylark [656]	Species or species habitat
	likely to occur within area
	inverted a second results and a
Carduelis carduelis	
European Goldfinch [403]	Species or species habitat
	likely to occur within area
	·
Columba livia	
Rock Pigeon, Rock Dove, Domestic Pigeon [803]	Species or species habitat
	likely to occur within area
Passer domesticus	
House Sparrow [405]	Species or species habitat
	likely to occur within area
Ctronton alia ahinanaia	
Streptopelia chinensis	
Spotted Turtle-Dove [780]	Species or species habitat
	likely to occur within area
Sturnus vulgaris	
•	Species or species habitat
Common Starling [389]	Species or species habitat likely to occur within area
	likely to occur within area
Turdus merula	
Common Blackbird, Eurasian Blackbird [596]	Species or species habitat
common Blackbird, Editablan Blackbird [650]	likely to occur within area
	e.y to occur in the contract of
Frogs	
riogo	
Rhinella marina	
	Species or species habitat
Rhinella marina	Species or species habitat likely to occur within area
Rhinella marina Cane Toad [83218]	·
Rhinella marina	·
Rhinella marina Cane Toad [83218]	·
Rhinella marina Cane Toad [83218]  Mammals	·
Rhinella marina Cane Toad [83218]  Mammals Bos taurus	likely to occur within area
Rhinella marina Cane Toad [83218]  Mammals Bos taurus Domestic Cattle [16]	likely to occur within area  Species or species habitat
Rhinella marina Cane Toad [83218]  Mammals Bos taurus Domestic Cattle [16]  Canis lupus familiaris	Species or species habitat likely to occur within area
Rhinella marina Cane Toad [83218]  Mammals Bos taurus Domestic Cattle [16]	Species or species habitat likely to occur within area  Species or species habitat Species or species habitat
Rhinella marina Cane Toad [83218]  Mammals Bos taurus Domestic Cattle [16]  Canis lupus familiaris	Species or species habitat likely to occur within area
Rhinella marina Cane Toad [83218]  Mammals Bos taurus Domestic Cattle [16]  Canis lupus familiaris Domestic Dog [82654]	Species or species habitat likely to occur within area  Species or species habitat Species or species habitat
Rhinella marina Cane Toad [83218]  Mammals Bos taurus Domestic Cattle [16]  Canis lupus familiaris Domestic Dog [82654]  Felis catus	Species or species habitat likely to occur within area  Species or species habitat likely to occur within area
Rhinella marina Cane Toad [83218]  Mammals Bos taurus Domestic Cattle [16]  Canis lupus familiaris Domestic Dog [82654]	Species or species habitat likely to occur within area  Species or species habitat likely to occur within area  Species or species habitat likely to occur within area  Species or species habitat
Rhinella marina Cane Toad [83218]  Mammals Bos taurus Domestic Cattle [16]  Canis lupus familiaris Domestic Dog [82654]  Felis catus	Species or species habitat likely to occur within area  Species or species habitat likely to occur within area
Rhinella marina Cane Toad [83218]  Mammals Bos taurus Domestic Cattle [16]  Canis lupus familiaris Domestic Dog [82654]  Felis catus Cat, House Cat, Domestic Cat [19]	Species or species habitat likely to occur within area  Species or species habitat likely to occur within area  Species or species habitat likely to occur within area  Species or species habitat
Rhinella marina Cane Toad [83218]  Mammals Bos taurus Domestic Cattle [16]  Canis lupus familiaris Domestic Dog [82654]  Felis catus Cat, House Cat, Domestic Cat [19]	Species or species habitat likely to occur within area  Species or species habitat likely to occur within area  Species or species habitat likely to occur within area
Rhinella marina Cane Toad [83218]  Mammals Bos taurus Domestic Cattle [16]  Canis lupus familiaris Domestic Dog [82654]  Felis catus Cat, House Cat, Domestic Cat [19]	Species or species habitat likely to occur within area  Species or species habitat likely to occur within area  Species or species habitat likely to occur within area  Species or species habitat likely to occur within area  Species or species habitat
Rhinella marina Cane Toad [83218]  Mammals Bos taurus Domestic Cattle [16]  Canis lupus familiaris Domestic Dog [82654]  Felis catus Cat, House Cat, Domestic Cat [19]	Species or species habitat likely to occur within area  Species or species habitat likely to occur within area  Species or species habitat likely to occur within area
Rhinella marina Cane Toad [83218]  Mammals Bos taurus Domestic Cattle [16]  Canis lupus familiaris Domestic Dog [82654]  Felis catus Cat, House Cat, Domestic Cat [19]  Feral deer Feral deer species in Australia [85733]	Species or species habitat likely to occur within area  Species or species habitat likely to occur within area  Species or species habitat likely to occur within area  Species or species habitat likely to occur within area  Species or species habitat
Rhinella marina Cane Toad [83218]  Mammals Bos taurus Domestic Cattle [16]  Canis lupus familiaris Domestic Dog [82654]  Felis catus Cat, House Cat, Domestic Cat [19]  Feral deer Feral deer species in Australia [85733]  Lepus capensis	Species or species habitat likely to occur within area  Species or species habitat likely to occur within area  Species or species habitat likely to occur within area  Species or species habitat likely to occur within area  Species or species habitat likely to occur within area
Rhinella marina Cane Toad [83218]  Mammals Bos taurus Domestic Cattle [16]  Canis lupus familiaris Domestic Dog [82654]  Felis catus Cat, House Cat, Domestic Cat [19]  Feral deer Feral deer species in Australia [85733]	Species or species habitat likely to occur within area  Species or species habitat likely to occur within area  Species or species habitat likely to occur within area  Species or species habitat likely to occur within area  Species or species habitat likely to occur within area  Species or species habitat likely to occur within area
Rhinella marina Cane Toad [83218]  Mammals Bos taurus Domestic Cattle [16]  Canis lupus familiaris Domestic Dog [82654]  Felis catus Cat, House Cat, Domestic Cat [19]  Feral deer Feral deer species in Australia [85733]  Lepus capensis	Species or species habitat likely to occur within area  Species or species habitat likely to occur within area  Species or species habitat likely to occur within area  Species or species habitat likely to occur within area  Species or species habitat likely to occur within area
Rhinella marina Cane Toad [83218]  Mammals Bos taurus Domestic Cattle [16]  Canis lupus familiaris Domestic Dog [82654]  Felis catus Cat, House Cat, Domestic Cat [19]  Feral deer Feral deer species in Australia [85733]  Lepus capensis	Species or species habitat likely to occur within area  Species or species habitat likely to occur within area  Species or species habitat likely to occur within area  Species or species habitat likely to occur within area  Species or species habitat likely to occur within area  Species or species habitat likely to occur within area
Rhinella marina Cane Toad [83218]  Mammals Bos taurus Domestic Cattle [16]  Canis lupus familiaris Domestic Dog [82654]  Felis catus Cat, House Cat, Domestic Cat [19]  Feral deer Feral deer species in Australia [85733]  Lepus capensis Brown Hare [127]  Mus musculus	Species or species habitat likely to occur within area  Species or species habitat likely to occur within area  Species or species habitat likely to occur within area  Species or species habitat likely to occur within area  Species or species habitat likely to occur within area  Species or species habitat likely to occur within area
Rhinella marina Cane Toad [83218]  Mammals Bos taurus Domestic Cattle [16]  Canis lupus familiaris Domestic Dog [82654]  Felis catus Cat, House Cat, Domestic Cat [19]  Feral deer Feral deer species in Australia [85733]  Lepus capensis Brown Hare [127]	Species or species habitat likely to occur within area  Species or species habitat likely to occur within area  Species or species habitat likely to occur within area  Species or species habitat likely to occur within area  Species or species habitat likely to occur within area  Species or species habitat likely to occur within area  Species or species habitat likely to occur within area
Rhinella marina Cane Toad [83218]  Mammals Bos taurus Domestic Cattle [16]  Canis lupus familiaris Domestic Dog [82654]  Felis catus Cat, House Cat, Domestic Cat [19]  Feral deer Feral deer species in Australia [85733]  Lepus capensis Brown Hare [127]  Mus musculus	Species or species habitat likely to occur within area  Species or species habitat likely to occur within area  Species or species habitat likely to occur within area  Species or species habitat likely to occur within area  Species or species habitat likely to occur within area  Species or species habitat likely to occur within area
Rhinella marina Cane Toad [83218]  Mammals Bos taurus Domestic Cattle [16]  Canis lupus familiaris Domestic Dog [82654]  Felis catus Cat, House Cat, Domestic Cat [19]  Feral deer Feral deer species in Australia [85733]  Lepus capensis Brown Hare [127]  Mus musculus	Species or species habitat likely to occur within area  Species or species habitat likely to occur within area  Species or species habitat likely to occur within area  Species or species habitat likely to occur within area  Species or species habitat likely to occur within area  Species or species habitat likely to occur within area  Species or species habitat likely to occur within area
Rhinella marina Cane Toad [83218]  Mammals Bos taurus Domestic Cattle [16]  Canis lupus familiaris Domestic Dog [82654]  Felis catus Cat, House Cat, Domestic Cat [19]  Feral deer Feral deer species in Australia [85733]  Lepus capensis Brown Hare [127]  Mus musculus House Mouse [120]	Species or species habitat likely to occur within area  Species or species habitat likely to occur within area  Species or species habitat likely to occur within area  Species or species habitat likely to occur within area  Species or species habitat likely to occur within area  Species or species habitat likely to occur within area  Species or species habitat likely to occur within area
Rhinella marina Cane Toad [83218]  Mammals Bos taurus Domestic Cattle [16]  Canis lupus familiaris Domestic Dog [82654]  Felis catus Cat, House Cat, Domestic Cat [19]  Feral deer Feral deer species in Australia [85733]  Lepus capensis Brown Hare [127]  Mus musculus House Mouse [120]  Oryctolagus cuniculus	Species or species habitat likely to occur within area  Species or species habitat likely to occur within area  Species or species habitat likely to occur within area  Species or species habitat likely to occur within area  Species or species habitat likely to occur within area  Species or species habitat likely to occur within area  Species or species habitat likely to occur within area

Name	Status	Type of Presence
		within area
Rattus norvegicus Brown Rat, Norway Rat [83]		Species or species habitat likely to occur within area
Rattus rattus Black Rat, Ship Rat [84]		Species or species habitat likely to occur within area
Sus scrofa Pig [6]		Species or species habitat likely to occur within area
Vulpes vulpes Red Fox, Fox [18]		Species or species habitat likely to occur within area
Plants		
Chrysanthemoides monilifera Bitou Bush, Boneseed [18983]		Species or species habitat may occur within area
Dolichandra unguis-cati Cat's Claw Vine, Yellow Trumpet Vine, Cat's Claw Creeper, Funnel Creeper [85119]	1	Species or species habitat likely to occur within area
Genista sp. X Genista monspessulana Broom [67538]		Species or species habitat may occur within area
Lantana camara Lantana, Common Lantana, Kamara Lantana, Lar leaf Lantana, Pink Flowered Lantana, Red Flower Lantana, Red-Flowered Sage, White Sage, Wild S [10892]	ed	Species or species habitat likely to occur within area
Lycium ferocissimum African Boxthorn, Boxthorn [19235]		Species or species habitat likely to occur within area
Opuntia spp. Prickly Pears [82753]		Species or species habitat likely to occur within area
Pinus radiata Radiata Pine Monterey Pine, Insignis Pine, Wildin Pine [20780]	g	Species or species habitat may occur within area
Rubus fruticosus aggregate Blackberry, European Blackberry [68406]		Species or species habitat likely to occur within area
Salix spp. except S.babylonica, S.x calodendron & Willows except Weeping Willow, Pussy Willow and Sterile Pussy Willow [68497]		Species or species habitat likely to occur within area
Salvinia molesta Salvinia, Giant Salvinia, Aquarium Watermoss, Ka Weed [13665]	ariba	Species or species habitat likely to occur within area
Senecio madagascariensis Fireweed, Madagascar Ragwort, Madagascar Groundsel [2624]		Species or species habitat likely to occur within area
Tamarix aphylla Athel Pine, Athel Tree, Tamarisk, Athel Tamarisk, Athel Tamarix, Desert Tamarisk, Flowering Cypres Salt Cedar [16018]		Species or species habitat likely to occur within area

### Caveat

The information presented in this report has been provided by a range of data sources as acknowledged at the end of the report.

This report is designed to assist in identifying the locations of places which may be relevant in determining obligations under the Environment Protection and Biodiversity Conservation Act 1999. It holds mapped locations of World and National Heritage properties, Wetlands of International and National Importance, Commonwealth and State/Territory reserves, listed threatened, migratory and marine species and listed threatened ecological communities. Mapping of Commonwealth land is not complete at this stage. Maps have been collated from a range of sources at various resolutions.

Not all species listed under the EPBC Act have been mapped (see below) and therefore a report is a general guide only. Where available data supports mapping, the type of presence that can be determined from the data is indicated in general terms. People using this information in making a referral may need to consider the qualifications below and may need to seek and consider other information sources.

For threatened ecological communities where the distribution is well known, maps are derived from recovery plans, State vegetation maps, remote sensing imagery and other sources. Where threatened ecological community distributions are less well known, existing vegetation maps and point location data are used to produce indicative distribution maps.

Threatened, migratory and marine species distributions have been derived through a variety of methods. Where distributions are well known and if time permits, maps are derived using either thematic spatial data (i.e. vegetation, soils, geology, elevation, aspect, terrain, etc) together with point locations and described habitat; or environmental modelling (MAXENT or BIOCLIM habitat modelling) using point locations and environmental data layers.

Where very little information is available for species or large number of maps are required in a short time-frame, maps are derived either from 0.04 or 0.02 decimal degree cells; by an automated process using polygon capture techniques (static two kilometre grid cells, alpha-hull and convex hull); or captured manually or by using topographic features (national park boundaries, islands, etc). In the early stages of the distribution mapping process (1999-early 2000s) distributions were defined by degree blocks, 100K or 250K map sheets to rapidly create distribution maps. More reliable distribution mapping methods are used to update these distributions as time permits.

Only selected species covered by the following provisions of the EPBC Act have been mapped:

- migratory and
- marine

The following species and ecological communities have not been mapped and do not appear in reports produced from this database:

- threatened species listed as extinct or considered as vagrants
- some species and ecological communities that have only recently been listed
- some terrestrial species that overfly the Commonwealth marine area
- migratory species that are very widespread, vagrant, or only occur in small numbers

The following groups have been mapped, but may not cover the complete distribution of the species:

- non-threatened seabirds which have only been mapped for recorded breeding sites
- seals which have only been mapped for breeding sites near the Australian continent

Such breeding sites may be important for the protection of the Commonwealth Marine environment.

## Coordinates

-32.35424 150.92211

# Acknowledgements

This database has been compiled from a range of data sources. The department acknowledges the following custodians who have contributed valuable data and advice:

- -Office of Environment and Heritage, New South Wales
- -Department of Environment and Primary Industries, Victoria
- -Department of Primary Industries, Parks, Water and Environment, Tasmania
- -Department of Environment, Water and Natural Resources, South Australia
- -Department of Land and Resource Management, Northern Territory
- -Department of Environmental and Heritage Protection, Queensland
- -Department of Parks and Wildlife, Western Australia
- -Environment and Planning Directorate, ACT
- -Birdlife Australia
- -Australian Bird and Bat Banding Scheme
- -Australian National Wildlife Collection
- -Natural history museums of Australia
- -Museum Victoria
- -Australian Museum
- -South Australian Museum
- -Queensland Museum
- -Online Zoological Collections of Australian Museums
- -Queensland Herbarium
- -National Herbarium of NSW
- -Royal Botanic Gardens and National Herbarium of Victoria
- -Tasmanian Herbarium
- -State Herbarium of South Australia
- -Northern Territory Herbarium
- -Western Australian Herbarium
- -Australian National Herbarium, Canberra
- -University of New England
- -Ocean Biogeographic Information System
- -Australian Government, Department of Defence
- Forestry Corporation, NSW
- -Geoscience Australia
- -CSIRO
- -Australian Tropical Herbarium, Cairns
- -eBird Australia
- -Australian Government Australian Antarctic Data Centre
- -Museum and Art Gallery of the Northern Territory
- -Australian Government National Environmental Science Program
- -Australian Institute of Marine Science
- -Reef Life Survey Australia
- -American Museum of Natural History
- -Queen Victoria Museum and Art Gallery, Inveresk, Tasmania
- -Tasmanian Museum and Art Gallery, Hobart, Tasmania
- -Other groups and individuals

The Department is extremely grateful to the many organisations and individuals who provided expert advice and information on numerous draft distributions.

Please feel free to provide feedback via the Contact Us page.



### **Search National Native Title Register**

The National Native Title Register (NNTR) is a register established under s. 192 of the Native Title Act 1993 (Cth).

The NNTR contains determinations of native title made by:

- the High Court of Australia
- the Federal Court of Australia
- or a recognised body such as South Australia's Supreme Court and Environment Resources and Development Court.

Further information about the NNTR is available.

Tribunal file no.		
	Federal Court file no.	
Short name		
	Case name	
State or Territory	ALL	
	Registered Native Title Body Corporate	
Representative A/TSI body		
area	Local government area	
Muswellbrook Shire Council		
Determination type	ALL	
	Legal process	
ALL		
Determination outcome	ALL	
	Determination date between	
and		
Sort by	Determination date	Search >
No results for current search criteria		

1 of 1 08-Mar-19, 11:55 am

### **Search Results**

#### 47 results found.

Baerami Homestead 300 Baerami Creek Rd	Baerami via Sandy Hollow, NSW, Australia	(Registered) Register of the National Estate (Non-statutory archive)
Balmoral 310 Denman Rd	Muswellbrook, NSW, Australia	(Registered) Register of the National Estate (Non-statutory archive)
Barber Shop (former) 7 Sydney St	Muswellbrook, NSW, Australia	(Registered) Register of the National Estate (Non-statutory archive)
Birralee 33 Brentwood St	Muswellbrook, NSW, Australia	(Registered) Register of the National Estate (Non-statutory archive)
Brighton Villa 12 Hunters Tce	Muswellbrook, NSW, Australia	(Registered) Register of the National Estate (Non-statutory archive)
Denman Courthouse (former) Palace St	Denman, NSW, Australia	(Registered) Register of the National Estate (Non-statutory archive)
Eatons Hotel 180-188 Bridge St	Muswellbrook, NSW, Australia	(Registered) Register of the National Estate (Non-statutory archive)
Eatons Hotel Group 164-188 Bridge St	Muswellbrook, NSW, Australia	(Registered) Register of the National Estate (Non-statutory archive)
Edinglassie 710 Denman Rd	Muswellbrook, NSW, Australia	(Indicative Place) Register of the National Estate (Non-statutory archive)
Goulburn River National Park Kerrabee Rd	Sandy Hollow, NSW, Australia	(Registered) Register of the National Estate (Non-statutory archive)

Hennor and Garden 3 Lorne St	Muswellbrook, NSW, Australia	(Registered) Register of the National Estate (Non-statutory archive)
House 178 Bridge St	Muswellbrook, NSW, Australia	(Registered) Register of the National Estate (Non-statutory archive)
House - St Vincent De Paul Shop 174-176 Bridge St	Muswellbrook, NSW, Australia	(Registered) Register of the National Estate (Non-statutory archive)
House and Former Shop 164-166 Bridge St	Muswellbrook, NSW, Australia	(Registered) Register of the National Estate (Non-statutory archive)
Hunter River Road Bridge Kayuga Rd	Muswellbrook, NSW, Australia	(Registered) Register of the National Estate (Non-statutory archive)
Indigenous Place	Sandy Hollow, NSW, Australia	(Removed from Register or IL) Register of the National Estate (Non-statutory archive)
Loxton House 142-144 Bridge St	Muswellbrook, NSW, Australia	(Registered) Register of the National Estate (Non-statutory archive)
Manobalai Nature Reserve (1978 boundary) Dry Creek Rd	Wybong, NSW, Australia	(Registered) Register of the National Estate (Non-statutory archive)
Masonic Hall 75 Bridge St	Muswellbrook, NSW, Australia	(Indicative Place) Register of the National Estate (Non-statutory archive)
Merton Cottage 4883 Jerrys Plains Rd	Denman, NSW, Australia	(Registered) Register of the National Estate (Non-statutory archive)
Muswellbrook Post Office 7 Bridge St	Muswellbrook, NSW, Australia	( <u>Listed place</u> ) Commonwealth Heritage List

Overdene 79 Bengalla Rd	Bengalla via Muswellbrook, NSW, Australia	(Registered) Register of the National Estate (Non-statutory archive)
Pickering and Outbuildings 221 Mangoola Rd	Denman, NSW, Australia	(Registered) Register of the National Estate (Non-statutory archive)
Police Station William St	Muswellbrook, NSW, Australia	(Registered) Register of the National Estate (Non-statutory archive)
Presbyterian Church (original building) Hill St	Muswellbrook, NSW, Australia	(Registered) Register of the National Estate (Non-statutory archive)
Presbyterian Manse (former) 106 Hill St	Muswellbrook, NSW, Australia	(Registered) Register of the National Estate (Non-statutory archive)
Railway Cottage and Adjacent Fig Tree 27 Brook St	Muswellbrook, NSW, Australia	(Registered) Register of the National Estate (Non-statutory archive)
Railway Hotel 10-14 Market St	Muswellbrook, NSW, Australia	(Registered) Register of the National Estate (Non-statutory archive)
Railway Station Market St	Muswellbrook, NSW, Australia	(Registered) Register of the National Estate (Non-statutory archive)
Royal Hotel (former) 1 Sydney St	Muswellbrook, NSW, Australia	(Registered) Register of the National Estate (Non-statutory archive)
Shop (former) 172 Bridge St	Muswellbrook, NSW, Australia	(Registered) Register of the National Estate (Non-statutory archive)
Skellatar Tindale St	Muswellbrook, NSW, Australia	(Registered) Register of the National Estate (Non-statutory archive)

St Albans Anglican Church & Grounds Brook St	Muswellbrook, NSW, Australia	(Registered) Register of the National Estate (Non-statutory archive)
St Albans Precinct Brook St	Muswellbrook, NSW, Australia	(Registered) Register of the National Estate (Non-statutory archive)
St Albans Rectory Brook St	Muswellbrook, NSW, Australia	(Registered) Register of the National Estate (Non-statutory archive)
St Albans Sunday School 15 HuntersTce	Muswellbrook, NSW, Australia	(Registered) Register of the National Estate (Non-statutory archive)
St James Catholic Church 4 Brook St	Muswellbrook, NSW, Australia	(Registered) Register of the National Estate (Non-statutory archive)
St Johns Presbyterian Church Hill St	Muswellbrook, NSW, Australia	(Registered) Register of the National Estate (Non-statutory archive)
St Johns Presbyterian Church Precinct Hill St	Muswellbrook, NSW, Australia	(Registered) Register of the National Estate (Non-statutory archive)
St Matthias Anglican Church 23-25 Palace St	Denman, NSW, Australia	(Registered) Register of the National Estate (Non-statutory archive)
The Blue Mountains	Katoomba, NSW, Australia	(Indicative place) Register of the National Estate (Non-statutory archive)
The Greater Blue Mountains Area Great Western Hwy	Katoomba, NSW, Australia	( <u>Declared property</u> ) World Heritage List
The Greater Blue Mountains Area Greater Western Hwy	Katoomba, NSW, Australia	( <u>Listed place</u> ) National Heritage List
The Greater Blue Mountains Area - Additional Values Great Western Hwy	Katoomba, NSW, Australia	( <u>Nominated place</u> ) National Heritage List

Trinity Uniting Church 110 Bridge St  $Muswell brook, \, NSW, \quad (\underline{Indicative \, Place})$ Australia Register of the National Estate (Non-statutory archive) Weidmann Cottage (former) 132-134 Bridge St Muswellbrook, NSW, (Registered) Australia Register of the National Estate (Non-statutory archive) Wollemi National Park (1980 boundary) The Putty Rd Singleton, NSW,  $(\underline{Registered})$ Australia Register of the National Estate (Non-statutory archive)

Report Produced: Thu Feb 7 14:27:40 2019

Accessibility | Disclaimer | Privacy | © Commonwealth of Australia



Home > Topics > Heritage places and items > Search for heritage

### **Search for NSW heritage**

Return to search page where you can refine/broaden your search.

#### Statutory listed items

Information and items listed in the State Heritage Inventory come from a number of sources. This means that there may be several entries for the same heritage item in the database. For clarity, the search results have been divided into three sections.

- Section 1 contains Aboriginal Places declared by the **Minister for the Environment** under the National Parks and Wildlife Act. This information is provided by the Heritage Division.
- Section 2 contains heritage items listed by the Heritage Council of NSW under the NSW Heritage Act. This includes listing on the State Heritage Register, an Interim Heritage Order or protected under section 136 of the NSW Heritage Act. This information is provided by the Heritage Division.
- Section 3 contains items listed by local councils on Local Environmental Plans under the Environmental Planning and Assessment Act, 1979 and State government agencies under s.170 of the Heritage Act. This information is provided by local councils and State government agencies.

### Section 1. Aboriginal Places listed under the National Parks and Wildlife Act.

Your search did not return any matching results.

### Section 2. Items listed under the NSW Heritage Act.

Your search returned 8 records.

Item name	Address	Suburb	LGA	SHR
Eatons Hotel & St Vincent De Paul Group	178, 180-188 Bridge Street	Muswellbrook	Muswellbrook	00331
<u>Edinglassie</u>	710 Denman Road	Muswellbrook	Muswellbrook	00170
Loxton House	142-144 Bridge Street	Muswellbrook	Muswellbrook	00185
<u>Merton</u>	4883 Jerrys Plains Road	Denman	Muswellbrook	00159
Muswellbrook Railway Station and yard group	Main Northern railway	Muswellbrook	Muswellbrook	01208
Rous Lench	Denman Road	Edinglassie	Muswellbrook	00211
St. Alban's Anglican Church	Hunter Terrace	Muswellbrook	Muswellbrook	00458
Weidmann Cottage	132 Bridge Street	Muswellbrook	Muswellbrook	00260

### Section 3. Items listed by Local Government and State Agencies.

Your search returned 205 records.

Item name	Address	Suburb	LGA	Information source
Armitage House	2 Armitage Avenue	Muswellbrook	Muswellbrook	LGOV
Army munitions base	495 Rosemount Road	Denman	Muswellbrook	LGOV
Atherstone	5 Sowerby Street	Muswellbrook	Muswellbrook	GAZ
<u>Atherstone</u>	5 Sowerby Street	Muswellbrook	Muswellbrook	LGOV

Baerami Creek Shale Mines and Retort	Baerami Creek Road	Baerami	Muswellbrook	LGOV
Baerami Homestead	Berami Road via Sandy Hollow	Denman	Muswellbrook	GAZ
Baerami Homestead (including pedestrian bridge)	300 Baerami Creek Road	Baerami	Muswellbrook	LGOV
Baerami School of Arts	1361 Bylong Valley Way	Baerami	Muswellbrook	LGOV
<u>Bakery</u>	49 Ogilvie Street	Denman	Muswellbrook	LGOV
<u>Balmoral</u>	310 Denman Road	Muswellbrook	Muswellbrook	LGOV
<u>Balmoral</u>	Denman Road	Muswellbrook	Muswellbrook	GAZ
Barber Shop	5 Sydney Street	Muswellbrook	Muswellbrook	GAZ
Beer Homestead	721 Edderton Road	Muswellbrook	Muswellbrook	LGOV
<u>Belmont</u>	721 Edderton Road	Muswellbrook	Muswellbrook	LGOV
Bengalla Homestead	183 Bengalla Road	Bengalla	Muswellbrook	LGOV
Billiards Building	36-40 Bridge Street	Muswellbrook	Muswellbrook	LGOV
<u>Birralee</u>	33 Brentwood Street (Cnr Brecht Street)	Muswellbrook	Muswellbrook	LGOV
<u>Birralee</u>	Brecht Street	Muswellbrook	Muswellbrook	GAZ
Blunt's Butter Factory	179 Overton Road	Bengalla	Muswellbrook	LGOV
Brighton Villa	12 Hunter Street	Muswellbrook	Muswellbrook	GAZ
Brighton Villa	12 Hunter Terrace	Muswellbrook	Muswellbrook	LGOV
<u>Brogheda</u>	6 Yarraman Road	Manobalai	Muswellbrook	LGOV
Business Heritage Conservation Area		Muswellbrook	Muswellbrook	LGOV
Campbell & Co Store, Former	54	Muswellbrook	Muswellbrook	GAZ
Campbell's Corner	60 Bridge Street	Muswellbrook	Muswellbrook	LGOV
Cordial Factory (Demolished)	Muswellbrook Road	Denman	Muswellbrook	LGOV
Courthouse & Police Station, Former	Palace Street	Denman	Muswellbrook	GAZ
Dalmar Stud	690 Bengalla Road	Bengalla	Muswellbrook	LGOV
<u>Denman Bridge over Hunter</u> <u>River</u>	Golden Highway	Denman	Muswellbrook	SGOV
Denman Conservation Area		Denman	Muswellbrook	GAZ
Denman Heritage Conservation Area		Denman	Muswellbrook	LGOV
<u>Denman Hotel</u>	1-5 Ogilvie Street (corner of Palace Street)	Denman	Muswellbrook	LGOV
Denman Masonic Lodge	18 Jerdan Street	Denman	Muswellbrook	LGOV
Denman Memorial Hall	30 Ogilvie Street	Denman	Muswellbrook	LGOV
Eatons Group	164-166,172, 174, 178, 180 and 188 Bridge Street	Muswellbrook	Muswellbrook	GAZ

Eatons Group - house	178 Bridge Street	Muswellbrook	Muswellbrook	LGOV
Eatons Group - shop	172 Bridge Street	Muswellbrook	Muswellbrook	LGOV
Eatons Group - St Vincent de Paul Society building	174-176 Bridge Street	Muswellbrook	Muswellbrook	LGOV
Eatons Hotel	182-184 Bridge Street	Muswellbrook	Muswellbrook	LGOV
Edderton Homestead	Edderton Road	Muswellbrook	Muswellbrook	LGOV
<u>Edinglassie</u>	710 Denman Road	Muswellbrook	Muswellbrook	LGOV
Edward Higgens Building	30-32 Bridge Street	Muswellbrook	Muswellbrook	LGOV
Ellamara	1831 Merriwa Road	Sandy Hollow	Muswellbrook	LGOV
<u>Fairview</u>	Hebden Road	Liddell	Muswellbrook	LGOV
Farrells Auto One	5 Maitland Street	Muswellbrook	Muswellbrook	LGOV
Fitzgerald /Olympic Park Gates	Wilkinson Avenue	Muswellbrook	Muswellbrook	LGOV
Former Anglican Church Rectory	21 Palace Street	Denman	Muswellbrook	LGOV
Former barber shop	7 Sydney Street	Muswellbrook	Muswellbrook	LGOV
Former butter factory	14-15 Aberdeen Street	Muswellbrook	Muswellbrook	LGOV
Former Campbell's and Costore	52 Bridge Street	Muswellbrook	Muswellbrook	LGOV
Former CBC Bank	35 Ogilvie Street	Denman	Muswellbrook	LGOV
Former Court House Group - police station, residence and lockup	32 Palace Street	Denman	Muswellbrook	LGOV
Former hospital	37 Sowerby Street	Muswellbrook	Muswellbrook	LGOV
Former picture theatre	17 Bridge Street	Muswellbrook	Muswellbrook	LGOV
Former post office	3179 Bylong Valley Way	Kerrabee	Muswellbrook	LGOV
Former Presbyterian manse	106 Hill Street	Muswellbrook	Muswellbrook	LGOV
Former private hospital	5 Crinoline Street	Denman	Muswellbrook	LGOV
Former Royal Hotel	1 Sydney Street	Muswellbrook	Muswellbrook	LGOV
Former School and Residence	1828 Merriwa Road	Ginats Creek	Muswellbrook	LGOV
Former school residence	80 Palace Street	Denman	Muswellbrook	LGOV
Former St John's Presbyterian Church	Hill Street	Muswellbrook	Muswellbrook	LGOV
PREVIOUS/OTHER NAME St Johns Presb				
<u>Gelston</u>	409 Sandy Creek Road	Muswellbrook	Muswellbrook	LGOV
Glenmunro - slab kitchen	4372 Jerrys Plains Road	Denman	Muswellbrook	LGOV
Goulburn River National Park	Goulburn River	Baerami	Muswellbrook	LGOV
Hennor	18-20 Maitland Street	Muswellbrook	Muswellbrook	LGOV
<u>Hennor</u>	Maitland Road	Muswellbrook	Muswellbrook	GAZ

Hillcrest	311 Hebden Road	Liddell	Muswellbrook	LGOV
Holbrook Stud	2030 Widden Valley Road	Baerami	Muswellbrook	LGOV
Hollydeen Shop and Garage	1010 Merriwa Road (Cnr Reedy Creek Road)	Hollydeen	Muswellbrook	LGOV
Hospital, Former	37 Sowerby Street	Muswellbrook	Muswellbrook	GAZ
House	5 Midanga Avenue	Muswellbrook	Muswellbrook	LGOV
<u>House</u>	9-11 Hunter Terrace	Muswellbrook	Muswellbrook	LGOV
Item	15 Hunter Terrace	Muswellbrook	Muswellbrook	GAZ
<u>Item</u>	27 Brovic Street	Muswellbrook	Muswellbrook	GAZ
Jerrys Plains Official Residence	Doyle Street	Jerrys Plains	Muswellbrook	SGOV
<u>Kayuga</u>	731 Kayuga Road	Kayuga	Muswellbrook	LGOV
<u>Kayuga Bridge</u>	Kayuga Road	Muswellbrook	Muswellbrook	LGOV
<u>Kayuga Bridge over Hunter</u> <u>River</u>	Kayuga Road	Muswellbrook	Muswellbrook	SGOV
Kerb and Guttering - Brook Street	Brook Street (Bridge Street to railway line)	Muswellbrook	Muswellbrook	LGOV
Kerb and Guttering - Sydney Street	Sydney Street (Maitland Street to Haydon Street)	Muswellbrook	Muswellbrook	LGOV
Keys Family Private Cemetery	Bengalla Road	Bengalla	Muswellbrook	LGOV
Keys Family Private Cemetery	Bengalla Road	Bengalla	Muswellbrook	GAZ
<u>Kildonan</u>	208 Bridge Street	Muswellbrook	Muswellbrook	LGOV
Koobahla Villa	Cook Street	Muswellbrook	Muswellbrook	GAZ
Koombahla Villa	23 Cook Street (Cnr Carl Street)	Muswellbrook	Muswellbrook	LGOV
Lime Kiln - E.I.E.I.O	540 Sandy Creek Road	Muswellbrook	Muswellbrook	LGOV
<u>Loxton House</u>	140-142 Bridge Street	Muswellbrook	Muswellbrook	LGOV
Manobalai Nature Reserve	Yarraman Road	Manobalai	Muswellbrook	LGOV
<u>Martindale</u>	Martindale Road	Denman	Muswellbrook	GAZ
Martindale Homestead	1150 Martindale Road	Denman	Muswellbrook	LGOV
Masonic Hall		Muswellbrook	Muswellbrook	GAZ
Masonic Lodge	75 Bridge Street	Muswellbrook	Muswellbrook	LGOV
Merton	4883 Jerrys Plains Road	Denman	Muswellbrook	LGOV
Merton Cemetery	5052 Jerrys Plains Road	Denman	Muswellbrook	LGOV
Merton Cemetery		Denman	Muswellbrook	GAZ
Minch's Wine Shop	18 Foley Street	Muswellbrook	Muswellbrook	LGOV
Muswellbrook Ambulance	Market, William Streets	Muswellbrook	Muswellbrook	SGOV
Muswellbrook Brick Works	Muswellbrook Common	Muswellbrook	Muswellbrook	LGOV
Muswellbrook Bridge	Kayuga Road	Muswellbrook	Muswellbrook	GAZ

Muswellbrook Cemetery	Bowman and Brecht Streets	Muswellbrook	Muswellbrook	LGOV
Muswellbrook Conservation Area		Muswellbrook	Muswellbrook	GAZ
Muswellbrook High School	King Street	Muswellbrook	Muswellbrook	LGOV
Muswellbrook Hotel	46 Market Street (Cnr Carl Street)	Muswellbrook	Muswellbrook	LGOV
Muswellbrook Hunter River Underbridge	Railway Locations, Ulan Line, 289.304 & 327.079 Kms		Muswellbrook	SGOV
Muswellbrook Infants School	Dolahenty Street (corner of King Street)	Muswellbrook	Muswellbrook	LGOV
Muswellbrook Police Station	William Street	Muswellbrook	Muswellbrook	LGOV
Muswellbrook Police Station , Former	26 William Street	Muswellbrook	Muswellbrook	SGOV
Muswellbrook Post Office	7 Bridge Street	Muswellbrook	Muswellbrook	LGOV
Muswellbrook Railway Precinct	Market Street	Muswellbrook	Muswellbrook	SGOV
Muswellbrook Railway Precinct	Market Street	Muswellbrook	Muswellbrook	SGOV
Muswellbrook Railway Station	Market Street	Muswellbrook	Muswellbrook	GAZ
Muswellbrook Railway Station	Market Street	Muswellbrook	Muswellbrook	LGOV
National Australia Bank building	46-50 Bridge Street	Muswellbrook	Muswellbrook	LGOV
Negoa Homestead	92 Wiltons Lane	Kayuga	Muswellbrook	LGOV
Negoa Homestead	Kayuga Road	Muswellbrook	Muswellbrook	GAZ
Oak Milk Factory	Hunter Street	Muswellbrook	Muswellbrook	LGOV
Old Kayuga Cemetery	Kayuga Road	Kayuga	Muswellbrook	GAZ
Old Kayuga Cemetery	30 Stair Street	Kayuga	Muswellbrook	LGOV
Old Kerrabee Homestead	3179 Bylong Valley Way	Kerrabee	Muswellbrook	LGOV
<u>Olinda</u>		Denman	Muswellbrook	GAZ
Olinda (Demolished)	Merriwa Road	Denman	Muswellbrook	LGOV
Original buildings	Ogilvie, virginia Streets	Denman	Muswellbrook	SGOV
<u>Overdene</u>	79 Bengalla Road	Muswellbrook	Muswellbrook	LGOV
<u>Overdene</u>	Bengalla Road	Muswellbrook	Muswellbrook	GAZ
Pickering	Mangoola Road	Denman	Muswellbrook	GAZ
Pickering	221 Mangoola Road	Denman	Muswellbrook	LGOV
Piercefield and Outbuildings	1532-1618 Denman Road	Denman	Muswellbrook	LGOV
Plashett Homestead	Edderton Road	Muswellbrook	Muswellbrook	LGOV
Police Residence, Former	Palace Street	Denman	Muswellbrook	GAZ
Police Station	William Street	Muswellbrook	Muswellbrook	GAZ
Portable Timber Lockup	Palace Street	Denman	Muswellbrook	GAZ

Post Office		Muswellbrook	Muswellbrook	GAZ
Presbyterian Manse	106 Hill Street	Muswellbrook	Muswellbrook	GAZ
Prince of Wales Tavern	28-30 Sydney Street	Muswellbrook	Muswellbrook	LGOV
Railway Depot	Victoria Street	Muswellbrook	Muswellbrook	GAZ
Railway depot (roundhouse)	Bell Street	Muswellbrook	Muswellbrook	LGOV
Railway Hotel	10-14 Market Street	Muswellbrook	Muswellbrook	LGOV
Railway signal box	Market Street	Muswellbrook	Muswellbrook	LGOV
Railway Terminus Site	Turner Street	Denman	Muswellbrook	LGOV
Residence - Timber Cottage	12 Palace Street	Denman	Muswellbrook	LGOV
Residential Heritage Conservation Area		Muswellbrook	Muswellbrook	LGOV
Roman Catholic Church	Palace Street	Denman	Muswellbrook	GAZ
Rosemount Winery	659 Rosemount Road	Denman	Muswellbrook	LGOV
Rosevale Cottage	687 Kayuga Road	Kayuga	Muswellbrook	LGOV
Rous Lench	710 Denman Road	Muswellbrook	Muswellbrook	LGOV
Royal Hotel	10-16 Bridge Street	Muswellbrook	Muswellbrook	LGOV
Royal Hotel	10 Ogilvie Street (corner of Palace Street)	Denman	Muswellbrook	LGOV
Royal Hotel	Palace Street	Denman	Muswellbrook	GAZ
Royal Hotel (original)	Ogilvie Street	Denman	Muswellbrook	LGOV
Royal Hotel, Former	1 Sydney Street	Muswellbrook	Muswellbrook	GAZ
Rumbo Bush School	"Mayland"	Denman	Muswellbrook	LGOV
Rural Bank Buidling (Demolished - 1991)	45 Bridge Street (Cnr Brook Street)	Muswellbrook	Muswellbrook	LGOV
School of Arts	Main Road	Baerami	Muswellbrook	GAZ
School of Arts/Town Hall	3 Bridge Street	Muswellbrook	Muswellbrook	LGOV
Shale Oil Retort Relics	1590 Merriwa Road	Sandy Hollow	Muswellbrook	LGOV
Shamrock Hotel	30 William Street	Muswellbrook	Muswellbrook	LGOV
Shop façade	34 Bridge Street	Muswellbrook	Muswellbrook	GAZ
Shop Front		Muswellbrook	Muswellbrook	LGOV
Shop front	34 Bridge Street	Muswellbrook	Muswellbrook	LGOV
Simpson Park and Reserve	Market Street (corner of Sydney Street)	Muswellbrook	Muswellbrook	LGOV
Skellatar - St Mary's Catholic School	17 Fitzgerald Avenue	Muswellbrook	Muswellbrook	LGOV
Slab Cottage	Main Road	Kerrabee	Muswellbrook	GAZ
St Alban's Anglican Church	20 Brook Street	Muswellbrook	Muswellbrook	LGOV
St Alban's Anglican Church	Corner Hunter Terrace	Muswellbrook	Muswellbrook	LGOV

Rectory	and Brook Street			
St Alban's Anglican Church Sunday School	15 Hunter Terrace	Muswellbrook	Muswellbrook	LGOV
St Alban's Group	Brook Street	Muswellbrook	Muswellbrook	LGOV
St Alban's Precinct	Brook Street and Hunter Terrace	Muswellbrook	Muswellbrook	GAZ
St Alban's Precinct	Brovic Street	Muswellbrook	Muswellbrook	GAZ
St Alban's Precinct	Hunter Terrace	Muswellbrook	Muswellbrook	GAZ
<u>St Heliers</u>	70 St Heliers Road	Muswellbrook	Muswellbrook	LGOV
St Heliers Correctional Centre	McCully's Gap Road	Muswellbrook	Muswellbrook	SGOV
St Heliers Correctional Centre - Admin & outbuildings	McCully's Gap Road	Muswellbrook	Muswellbrook	SGOV
St Heliers Correctional Centre - Officers Accommodation	McCully's Gap Road	Muswellbrook	Muswellbrook	SGOV
St Heliers Correctional Centre - Stables	McCully's Gap Road	Muswellbrook	Muswellbrook	SGOV
St James' Roman Catholic Church	Brook Street	Muswellbrook	Muswellbrook	LGOV
St James' Roman Catholic Church Convent	Brook Street	Muswellbrook	Muswellbrook	LGOV
St James' Roman Catholic Presbytery	4 Sowerby Street	Muswellbrook	Muswellbrook	LGOV
St John's Anglican Church	1824 Merriwa Road	Giants Creek	Muswellbrook	LGOV
St John's Presbyterian Church	Hill Street	Muswellbrook	Muswellbrook	LGOV
St Joseph's Hall	80 Palace Street	Denman	Muswellbrook	LGOV
St Matthias' Anglican Church	33-35 Palace Street	Denman	Muswellbrook	LGOV
St. Heliers	McCulleys Gap Road	Muswellbrook	Muswellbrook	GAZ
St. James Roman Catholic Church including surrounds	Brook Street	Muswellbrook	Muswellbrook	GAZ
St. John's Presbyterian Church Precinct	Hill Street	Muswellbrook	Muswellbrook	GAZ
St. Mary's School Skelletar	Tindale Street	Muswellbrook	Muswellbrook	GAZ
St. Matthias Anglican Church	Palace Street	Denman	Muswellbrook	GAZ
Stone Bridge	Grass Tree Road	Muswellbrook	Muswellbrook	GAZ
Stone Bridge	Muscle Creek Road	Muswellbrook	Muswellbrook	LGOV
Taskers Pharmacy	26 Bridge Street	Muswellbrook	Muswellbrook	LGOV
Timber Cottage	129 Hill Street	Muswellbrook	Muswellbrook	LGOV
Uniting Church		Muswellbrook	Muswellbrook	GAZ
Uniting Church - Upper Hunter Parish Trinity Uniting Church	110 Bridge Street	Muswellbrook	Muswellbrook	LGOV
Valley Hotel/Motel	33 Sydney Street	Muswellbrook	Muswellbrook	LGOV
Water Pumping Station	Palace Street	Denman	Muswellbrook	LGOV

(Demolished)				
Weatherboard Hall	50 Palace Street (Cnr Turtle Street)	Denman	Muswellbrook	LGOV
Weidmann Cottage	126 Bridge Street	Muswellbrook	Muswellbrook	LGOV
Westpac Bank building	19 Bridge Street	Muswellbrook	Muswellbrook	LGOV
Widden Stud	1650 Widden Valley Road	Widden	Muswellbrook	LGOV
Wollemi National Park	Wollemi	Baerami	Muswellbrook	LGOV
Woodlands Stud	Woodlands Road	Denman	Muswellbrook	GAZ
Woodlands Stud	3933 Woodlands Road	Denman	Muswellbrook	LGOV
Wybong Cemetery	Yarraman Road	Wybong	Muswellbrook	LGOV
<u>Yammanie</u>	307 Denman Road	Muswellbrook	Muswellbrook	LGOV
Yarrawa Bridge over Goulburn River	Yarrawa Road	Denman	Muswellbrook	SGOV
Yarrawa Bridge over Hunter River	Yarrawa Road	Denman	Muswellbrook	LGOV

There was a total of 213 records matching your search criteria.

#### Key:

LGA = Local Government Area

GAZ= NSW Government Gazette (statutory listings prior to 1997), HGA = Heritage Grant Application, HS = Heritage Study, LGOV = Local Government, SGOV = State Government Agency.

**Note:** While the Heritage Division seeks to keep the Inventory up to date, it is reliant on State agencies and local councils to provide their data. Always check with the relevant State agency or local council for the most up-to-date information.